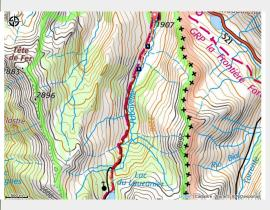


Lac du Lauzanier

Vallée haute Ubaye - Larche







Fétuque paniculée, (Festuca paniculata), en espèce très courante dans la pelouse subalpine. (MARTIN DHERMONT Laurent)

The proposed itinerary has been specifically adapted and awarded tourism and handicap status over the first 500 metres for wheelchair access. Off road "Joëlette" wheelchairs are available for free hire at Larche Tourism Office.

The Lauzanier valley was created by an immense glacier several thousand years ago. In the last century, hay fields extended over this area. The agricultural and pastoral use this land was put to has resulted in the presence of a wide diversity of flowering plants, including the emblematic "Queen of the Alps" (Eyringium alpinum).

Useful information

Practice: Hiking

Duration: 4 h

Length: 9.4 km

Trek ascent: 390 m

Difficulty: Easy

Type: Round trip

Themes: Fauna, Flora, Lake

Accessibility: Joelette, Wheelchair

Trek

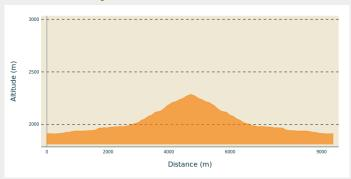
Departure: Pont Rouge carpark, 5 km

after Larche

Arrival: Lac du Lauzanier

Markings: PR Cities: 1. Larche 2. Val-d'Oronaye

Altimetric profile



Min elevation 1910 m Max elevation 2286 m

There are Mercantour National Park information signs at the carpark, follow GR5 (white and red markers) heading up the valley.

The first 500 metres are fully accessible for people in wheelchairs with no need for assistance and a multi-sensory information has been specially designed for visually impaired and hearing-impaired people (PNF/GMF sponsorship). The track heads gently upwards on the left bank of the Ubayette river which winds through a wetland area before passing close to sheepfolds at Eyssalps where you may be lucky enough to meet the shepherd and his sheep in the mountain pasture. As the track begins to rise, the waterfalls coming down from Enclausette and the Lac du Lauzanier can be seen on the left. Keep climbing until you reach the lake which reflects the summits which tower over it.

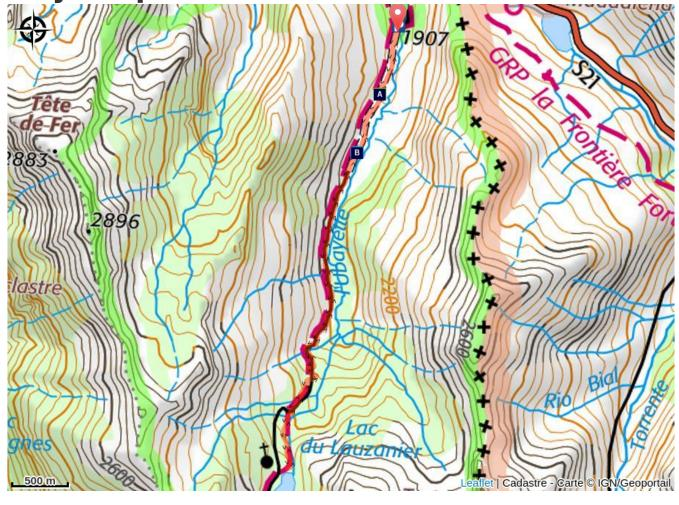
All along the path, you will easily be able to watch marmots. In the interests of their survival, please do not feed them and please respect the "quiet zones" which have been set in order to allow the marmots to live their lives in peace.

Hikers with energy to spare can continue the walk by walking around the right-hand side of the lake on path GR5-GR56, in much more mineral-based surroundings; this will lead them to the Pas de la Cavale (2671m) beneath the Trois Évêques peaks.

Follow the same route on the return journey.

We would like to remind you that because this path is entirely situated in the heart of the Mercantour National Park, no dogs are allowed, even if they are on a lead.

On your path...



The wetland zone (B)

All useful information

is in the midst of the park

The national park is an unrestricted natural area but subjected to regulations which must be known by all visitors.

A Advices

Pleasant and accessible, the Lauzanier valley is highly popular in summer. If you wish to avoid the crowd, it is best to set off early in the morning.

How to come?

Transports

Local bus lines in Alpes-de-Haute Provence. Regular/weekly lines Digne-les-Bains, Barcelonnette, Larche.

Departmental Council Transport Service

Tel.: 33 (0)4 92 30 08 00

www.cg04.fr

Access

Larche, 25km from Barcelonnette.

Advised parking

Pont Rouge carpark. In summer, a bus leaves from the hamlet of Malboisset.

Accessibility

Free rental of "Joëlette" off-road wheelchairs and of the "handi-ecoguide" for the blind.

Larche Tourism Office

Tel.: +33 4 92 84 33 58 https://www.ubaye.com

Mercantour National Park at Barcelonnette

Tel.: +33 4 92 81 21 31

https://mercantour-parcnational.fr

À Joelette **♣** Wheelchair

On your path...



The Tardieu hut prairies (A)

The prairies which surround the Tardieu hut are called "tall-festuca grassland". This name comes from the dominant plant species, a tall kind of grass which grow in tall, tough clumps. The list of plants which grow alongside this tall grass and form the combination of plants constituting tall-festuca areas is long, but one of the jewels in the crown is surely Alpine sea holly or Queen of the Alps with metallic blue shades. This is currently the last area with Alpine sea holly in Ubaye, the department and the National Park.

Attribution : François BRETON



The wetland zone (B)

From the pastoral hut at Tardieu, the track, which is horizontal at this point, overlooks the great plateau where the winding Ubayette sparkles.

A few thousand years ago, you would not have had to go much further to find a deep lake. This great flat area with its tender green hues was covered by a lake, which was hollowed out by the Lauzanier glacier. It was not very deep and was filled in by the deposits which came off the brittle slopes.

Attribution : BRETON François